

Walking and public transport map

Welcome to Earlsmead Primary School's active travel map! Use this map to help you plan safe and active journeys

You can use these maps to help you walk, cycle or use

If you travel to school by car, this map can help you find safe and convenient places to park and walk outside the 5 to 10 minute zones, avoiding busier and more congested roads.

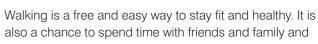
Join the thousands of pupils in Harrow who are already choosing to walk, cycle or use public transport to get

> "Being able to see nature change is the best part of walking to school."











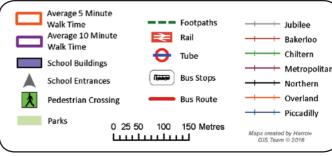




This map also shows which bus routes, trains or tubes can help you travel to Earlsmead Primary School.

To plan your journey and find out more about public transport in Harrow, visit the Transport for London website www.tfl.gov.uk





What's your favourite thing about walking to school?

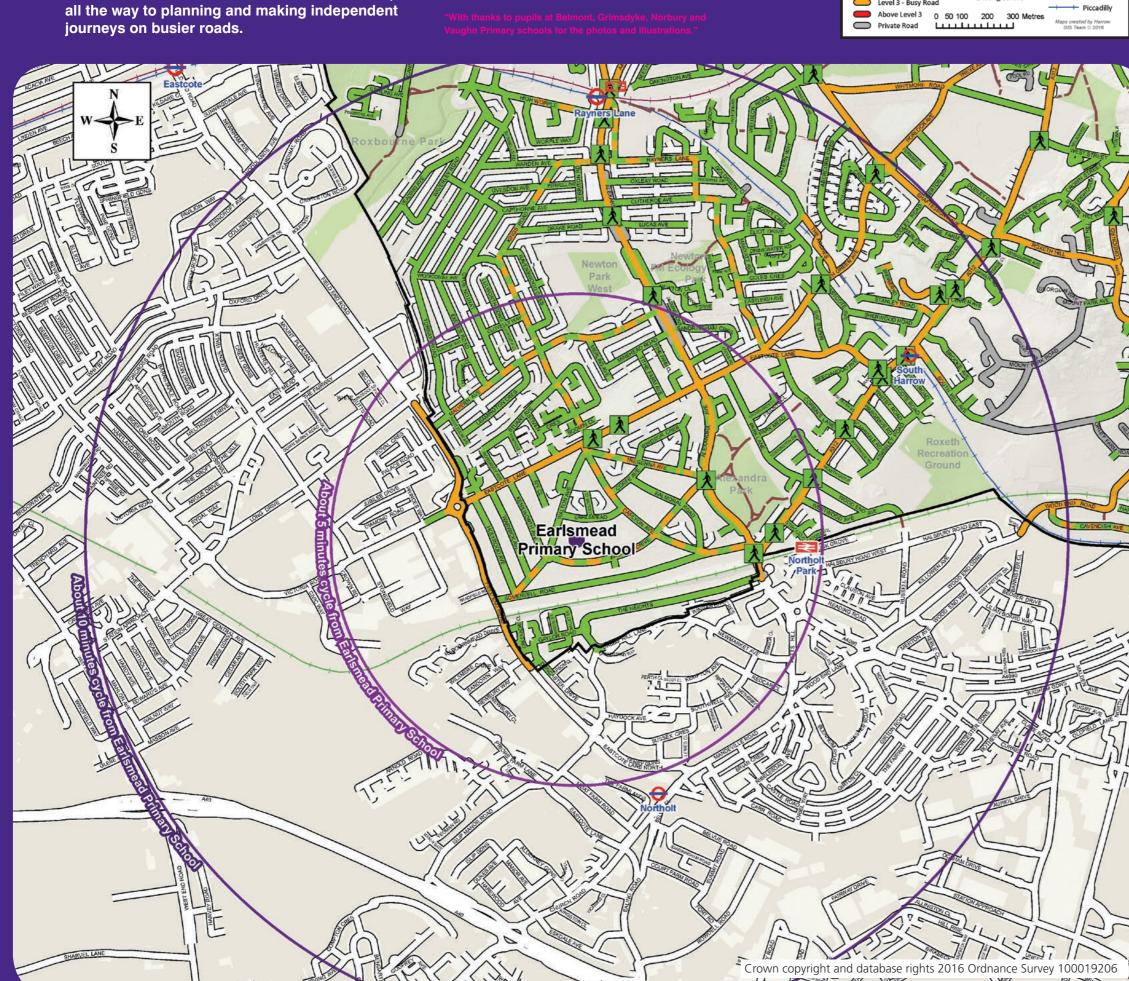
Bikeability

Bikeability is a cycle training programme designed to improve cycling skills and confidence. There are three Bikeability levels, designed to help trainees with the basics of balance and control, all the way to planning and making independent journeys on busier roads.

The roads are colour coded to show how suitable they are for cyclists of different Bikeability levels.

The grading was correct as of January 2016 and is subject to change. This map is advisory only and ndividuals travel at their own risk.







Travel to

Earlsmead Primary School



Cycling map - Bikeability levels

This map will help you plan a route to cycle to school based on your Bikeability and confidence levels.

Cycling to school

Cycling is a fun, fast and free way to travel and exercise. Free cycle training is available in Harrow for children and adults. Speak to your school or visit www.harrow.gov.uk/cycling to find out more.



Contact details

Travel Planning Team Tel: 020 8424 1607 Email: travelplanning@harrow.gov.uk www.harrow.gov.uk

