Wealdstone District Centre







CONTENTS

1.	WEALDSTONE DISTRICT CENTRE – INTRODUCTION	3
2.	HARROW AND SURROUNDING BOROUGHS	3
3.	RETAIL COMPOSITION	5
4.	AVAILABLE PROPERTY	7
5.	BUSINESS RATES	7
6.	PLANNING	8
7.	LOCAL POPULATION AND CATCHMENT AREA INFORMATION	10
8.	PUBLIC TRANSPORT AND CAR PARKING	13
_	STOMER PROFILES WITHIN 500M AND 1000M RADIUS OF HEADSTONE DRIVE	AND 17

1. Wealdstone District Centre - Introduction

Wealdstone is classified as a District Centre in the Council's Unitary Development Plan. It has around 160 shops and other services in the Centre.

The District Centre is focused along Wealdstone High Street with Harrow & Wealdstone Station located at the southern end.

Harrow & Wealdstone Station is served by London Overground and London Midland trains as well as the Bakerloo line on the underground.

A number of bus routes run along the High Street and the adjacent George Gange Way. Cars can access the High Street from the south only.

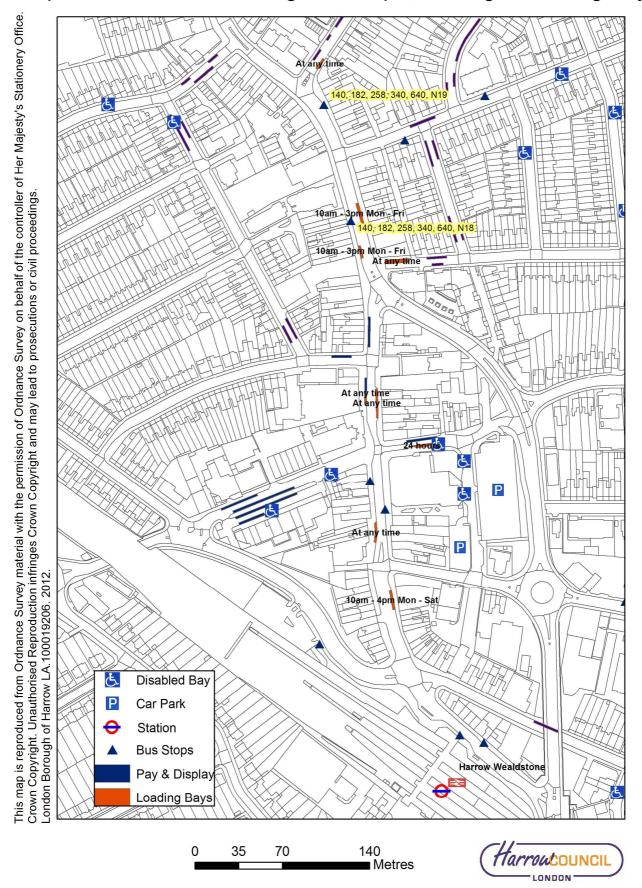
Wealdstone District Centre is located in 2 wards, Marlborough and Wealdstone.

Harrow and Surrounding Boroughs Watford Hertsmere Enfield Three Rivers Barnet Harrow Waltham Redbridge Haringey Forest Havering Islington Hackney South Bucks Camden Barking & Hillingdon , Dagenham Newham Tower City of Hamlets Ealing Southwark Hounslow Bexley Lambeth Wandsworth Lewisham Richmond Merton Kingston \ nogu Thames Bromley Sutton Croydon

Figure 1: Map of Wealdstone showing Bus Stops, Parking and Loading Bays

See Section 8 Public Transport & Car Parking for further information

Map of Wealdstone showing Bus Stops, Parking & Loading Bays

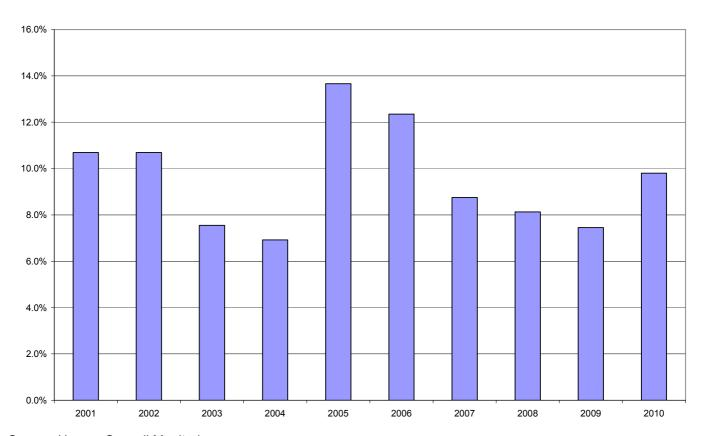


3. Retail Composition

Time of Dissipage	No of
Type of Business Comparison	Units
Clothes Shops	3
Shoe Shop	3 1
Tailors	1
Tallors	
Electrical, Photography, Con	nputing
Electrical goods & Computing	3
Internet Café	1
Food & Drink	
Bakers	1
Butcher	2
Grocers	15
Off License	1
Supermarket	4
Catering Services	2
Health & Personal	
Hair & Beauty	18
Dentist	2
Opticians	2 2 1
Chemist	1
Chinese Medicine	1
Health Centre/Clinic	1
Наша	
House Bathrooms	1
Carpets	1
Furniture	1
Hardware & Household	1
TIGITATIO & FIOGOGIOIO	'
Miscellaneous & Specia	list
Amusement Arcade	2
Betting Shop	2

Type of Business	No of Units
Car Parts	2
Charity Shop	2 2 1
Music Shop	1
Newsagent	2
Post office	1
Financial, Professional & Pro	perty
Accountants	2
Banks & Building Societies	5 5 1
Estate Agents	5
Insurance	
Solicitors	6
Restaurant/Take Aways/	
Take-away/Restaurant	21
Public House	6
Café	3
Services	
Car Hire	1
Dry Cleaners	1
Funeral Directors	2 1 2
Launderette	1
Mini Cabs	2
Recruitment	1
Company it	
Community Contro	1
Community Centre	1
Library Place of Worship	1
Liace of Moralib	

Vacancy Rate:
Number of Vacant Units as a Proportion of Total Units (2001 to 2010)



Source: Harrow Council Monitoring

4. Available Property

Rents for a standard retail unit in Wealdstone are between £11000 & £13000 per annum depending on exact location. This equates to £12 to £18 per square foot.

Local Estate Agents

The table lists a number of local estate agents in the area.

Company and Address	Telephone	Email and/or web site
David Wilson 29-31 High Street, Harrow-on-the-Hill, HA1 3HT	Tel: 0208 423 5933	david@davidwilsonproperty.com www.davidwilsonproperty.com
Ferrari Dewe Ferrari House, 102 College Road, Harrow HA1 1ES	Tel: 020 8427 4288 Fax: 020 8863 5466	enquiries@ferraridewe.co.uk www.ferraridewe.co.uk
David Charles 29 High Street Pinner HA5 5PJ	Tel: 020 8866 0001 Fax: 020 8868 2600	www.davidcharles.co.uk propertyconsultants@davidcharles.co.uk
VDBM 30A Green Lane Northwood Middlesex HA6 2QB	Tel: 01923 845222 Fax: 01923 832142	property@vdbm.co.uk www.vdbm.co.uk/
Andrew Pearce 55 Bridge Street Pinner Middlesex HA5 3JR	Tel: 020 8868 2424	www.andrew-pearce.co.uk
P K Properties 451 Alexandra Ave Harrow HA2 9SE	Tel: 020 8429 4249	www.pkproperties.co.uk
Chamberlain Commercial Evans House, 107 Marsh Rd, Pinner, Middlesex, HA5 5PA	Tel: 020 8429 6899	www.chamberlaincommercial.com info@chamberlaincommercial.com

5. Business Rates

Business rates can be calculated from the Valuation Office Agency web site (www.voa.gov.uk or telephone 020 8276 2800) or by contacting the Council's Business Rates department on 020 8901 2610 or vesting www.harrow.gov.uk/businessrates.

6. Planning

Primary frontages	Secondary frontages
19-71 High Street	1-13 Masons Avenue
The Sam Maguire P.H.	1-17B High Street
26-66 High Street	1-15B Headstone Drive
The Case is Altered P.H.	Post-Office - 30 Headstone Drive
	2-22 High Street
	73-87A High Street
	1-2 Church Parade
	86-112 High Street
	2-14 Canning Road

The Council's Planning Policy tries to maintain a level of retail uses in town centres. In the designated Primary Frontages (see table above), the following policy (Policy EM17) applies:

IN THE PRIMARY SHOPPING FRONTAGE OF HARROW METROPOLITAN CENTRE AND OF THE DISTRICT CENTRES, THE CHANGE OF USE OF SHOPS (CLASS A1) TO (PROFESSIONAL AND FINANCIAL SERVICES) (CLASS A2) OR (FOOD AND DRINK) (CLASS A3) WILL NORMALLY BE PERMITTED PROVIDED THAT:-

- A) THE PROPOSED USE PROVIDES A SERVICE THAT IS DIRECTLY RELATED TO A SHOPPING TRIP AND SUPPORTS THE RETAIL FUNCTION OF THE CENTRE:
- B) THE LENGTH OF THE PRIMARY FRONTAGE IN NON-RETAIL USE AT STREET LEVEL IN THE CENTRE (INCLUDING ANY OUTSTANDING PERMISSIONS) WOULD NOT EXCEED 15% OF THE TOTAL IN HARROW METROPOLITAN CENTRE AND 25% OF THE TOTAL IN THE DISTRICT CENTRES;
- C) A HARMFUL CONCENTRATION OF NON-RETAIL USES IS NOT CREATED OR ADDED TO;
- D) THE PREMISES CAN BE ADEQUATELY SERVICED WITHOUT CAUSING HARM TO HIGHWAY SAFETY AND CONVENIENCE; AND
- E) A WINDOW DISPLAY OR OTHER FRONTAGE APPROPRIATE TO THE SHOPPING AREA IS MAINTAINED.

NON CLASS A USES WILL NOT BE PERMITTED IN PRIMARY FRONTAGES.

In designated Secondary Frontages (see table above), the following policy (Policy EM17) applies:

IN THE SECONDARY SHOPPING FRONTAGES OF HARROW METROPOLITAN CENTRE AND OF THE DISTRICT CENTRES, THE CHANGE OF USE OF RETAIL SHOPS (CLASS A1) TO NON-RETAIL USES WILL NORMALLY BE PERMITTED PROVIDED THAT:-

- A) THE USE IS APPROPRIATE TO A TOWN CENTRE;
- B) THE USE IS PRIMARILY FOR VISITING MEMBERS OF THE PUBLIC;
- C) THE USE REQUIRES AN ACCESSIBLE LOCATION;
- D) THE LENGTH OF THE SECONDARY FRONTAGE IN NON-RETAIL USE AT STREET LEVEL IN THE CENTRE (INCLUDING ANY OUTSTANDING PERMISSIONS) WOULD NOT EXCEED 50% OF THE TOTAL;
- E) THE PREMISES CAN BE ADEQUATELY SERVICED WITHOUT CAUSING HARM TO HIGHWAY

SAFETY AND CONVENIENCE;

- F) A WINDOW DISPLAY OR OTHER FRONTAGE APPROPRIATE TO THE SHOPPING AREA IS MAINTAINED; AND
- G) A HARMFUL CONCENTRATION OF NON-RETAIL USES IS NOT CREATED OR ADDED TO. IN INSTANCES WHERE THE LONG TERM VACANCY RATE OF THE SECONDARY FRONTAGE OF THE CENTRE EXCEEDS 10%, THE COUNCIL WILL NORMALLY ALLOW ANY TOWN CENTRE USE, SUBJECT TO CRITERIA D) G) ABOVE.

If you are interested in a property but need to check on its planning status, please contact the Council's Planning Policy Team on 020 8736 6082.

7. Local Population and Catchment Area Information

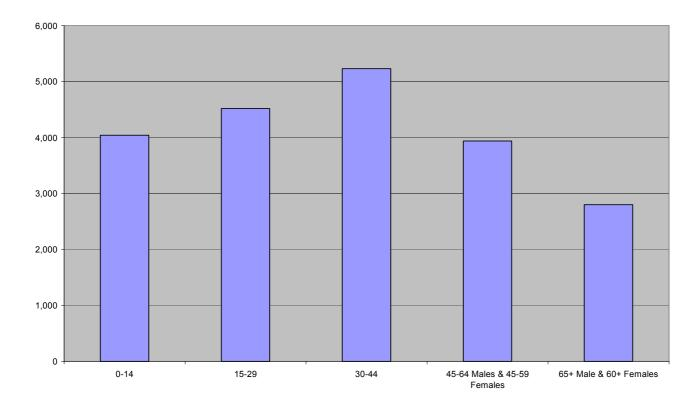
Within 0.5 kilometre of the centre of Wealdstone, there is a population of around 7,560 people. This increases to 23,530 within a 1 kilometre radius. A total of 20,520 people live in the 2 wards around Wealdstone.

Within 500 metres of Wealdstone, 55% are classified as within Harrow Segments G. Within 1 kilometre, almost 66% of households are made of Harrow Segments F & G. (see **Appendix A** for explanation of Harrow segments and further information).

Population by Age in Wealdstone Area (Marlborough and Wealdstone Wards)

Age Group	Population
0-14	4,040
15-29	4,520
30-44	5,230
45-64 Males & 45-59 Females	3,940
65+ Male & 60+ Females	2,800
Total	20,520

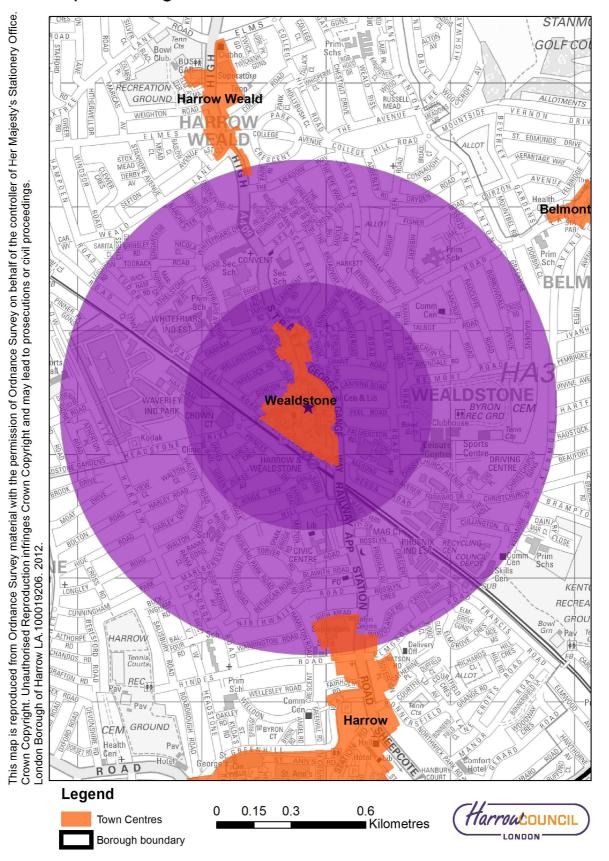
Source: Office for National Statistics - Mid-2010 Population Estimates © Crown Copyright 2011 Totals have been rounded to nearest 10



Map of Wealdstone with Nearest Other Town and District Centres

Closest Centres	Distance
Harrow	1.4 km (0.9 miles)
Harrow Weald	1.3 km (0.8 miles)
Belmont	1.4 km (0.9 miles)
Kenton	1.8 km (1.1 miles)

Map Showing 0.5km and 1km Distances from Wealdstone



8. Public Transport and Car Parking

Harrow and Wealdstone Station

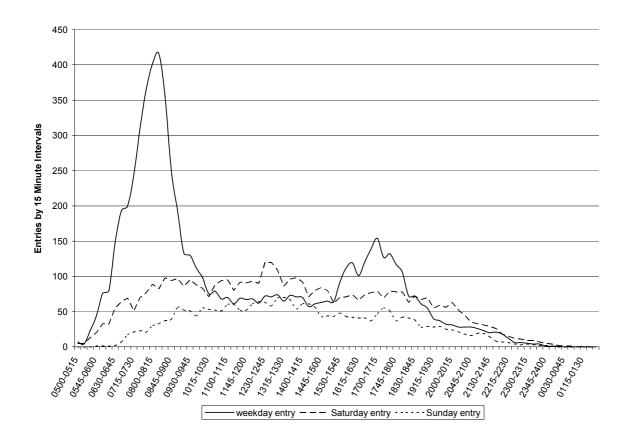
Pedestrian Entries and Exits - Weekday, Saturday and Sundays

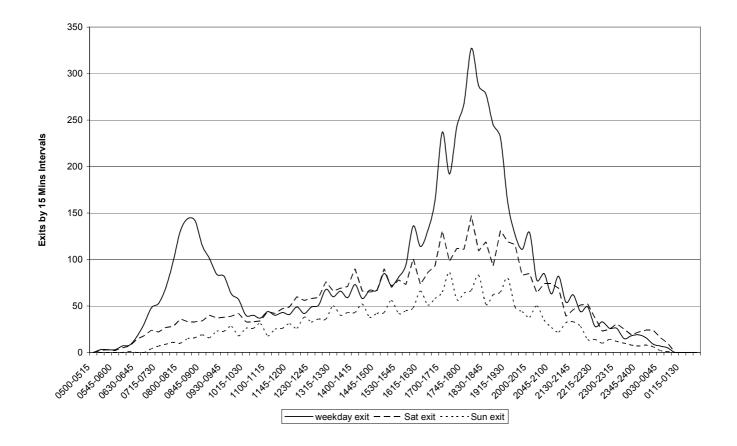
Around a total of **7000** people **enter** Harrow and Wealdstone station on a weekday. Around a total of **6800** people **exit** Harrow and Wealdstone station on a weekday.

During the week, the **peak time** for people

- entering Harrow and Wealdstone station is between 8.15 and 8.30 am
- exiting Harrow and Wealdstone station is between 6.00 and 6.15 pm

Source: TfL 2011





Bus Routes

8 bus routes serve Wealdstone District Centre.

Source: TfL

Bus number	
H10	From Harrow Bus Station To Harrow Bus Station
9	From Harrow Bus Station To Harrow Bus Station
140	24hr From Heathrow Airport Central Bus Station To Long Elmes
186	From Northwick Park Hospital Social Club To Brent Cross Shopping Centre
640	From South Harrow Station To Bentleywood High School
182	From Bannister Playing Fields To Brent Cross Shopping Centre
258	From Watford Junction Station To South Harrow Bus Station
340	From Edgware Station To Harrow Bus Station

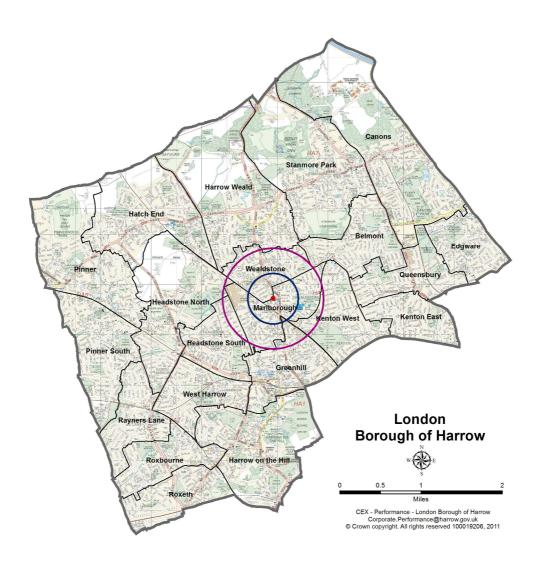
Car Parking

There is 30 minutes free parking at the Peel Road car park located between George Gange Way and High Street. There is also off street parking in Palmerston Road Car Park. There is limited on street parking available throughout the Centre as described in the table below and show in figure 1.

Pay & Display	Tariffs per Day	Days & Times
Palmerston Road Car Park	50p per hour	MON - SAT 8.00am -
		6.30pm
15 Headstone Drive	30p per 20 mins £10 over 3 hrs	MON - SAT 8.00am -
Outside In Toto		6.30pm
20 Headstone Drive		
Outside Heriot Catering		
30 Headstone Drive		
Outside Headstone Tandoori		
Sandridge Close	£3.50 per visit	MON - SAT 8.00am -
Behind Harrow & Wealdstone		6.30pm
Station		
Outside 2 Wolseley Road	30p per 30 mins up to 3 hrs	MON - SAT 8.00am -
Outside 72 Wolseley Road	£10 over 3 hrs	6.30pm
Opp. 3 Graham Road		
Montrose Road Outside Church		
Thompson Road		
Thompson Road		
Ladysmith Road		
Spencer Road		
Outside 5 Locket Road	30p per 30 mins up to 3 hrs	MON - SAT 10.00am -
	£10 over 3 hrs	3.00 pm
High Street, Wealdstone	30p per 20 minutes. £10 over 3	MON - SAT 8.00am -
Outside In Shops	hours	6.30pm
Gordon Road		
High Street, Wealdstone Opp	30p per 20 minutes. £10 over 3	MON - SAT 10.00am -
Police Station	hours	6.30pm
Canning Road	30p per 20 minutes. £10 over 3	MON - SAT 8.00am -
	hours	6.30pm
Masons Ave (Under Bridge)	30p per 20 minutes. £10 over 3	MON - SAT 10.00am -
	hours	4.00pm

APPENDIX A Harrow Council Wealdstone Customer Profiles

500m and 1000m Buffering around Headstone Drive & High Street





Produced by:

Harrow Council - Chief Executive: Corporate Performance Team

Customer Profiles within 500m and 1000m radius of Headstone Drive and High Street

Wealdstone

Customer Profiles around Headstone Drive and High Street

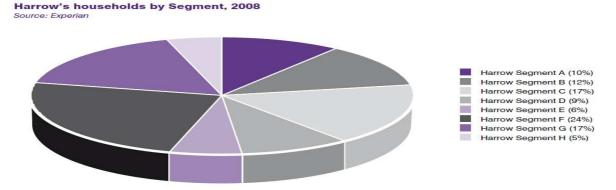


Source: Harrow Council: Experian, Customer Insight 2008



Harrow Customer Insight – Experian Customer Segments

- Harrow Experian Customer Insight Segments¹ are a snapshot of 2008 households to which we have added some local council, crime victim, health usage information & national Experian market data. Harrow has been segmented into 8 groups of customer behaviours to assist and support service planning & location and targeted communication strategies.
- 3,070 households are within 500 metres of Wealdstone road junction and 9,344 households are within 1,000 metres of the junction.



Breakdown of Harrow's households by Segment Vitality Profile

• The map and data of the area shows that Segment G dominates in the 500m & 1,000m Wealdstone area. In the 500m area 55% of households are Segment G – ethnic minorities in urban areas. In the 1,000 area just over a third are segment G and just under a third are segment F- Suburban larger families on moderate income.

¹© 2010 Harrow Council & Experian Ltd

Experian Customer Insight: The below tables displays the main customer characteristics and preferred communication channels of the locality. More detailed information on the segments can be provided from the Corporate Performance Team: Management Information Development

Management Information Development			
	500m Wealdstone Segment G 55.47% 1,000m Wealdstone Segment G 36.13%	500m Wealdstone Segment F 25.05% 1,000m Wealdstone Segment F 29.13%	1,000m Wealdstone Segment C 17.53% Borough Segment C 17%
	Borough Segment G 17%	Borough Segment F 24%	
	Ethnic minorities in urban areas Urban areas Singles, co-habitees, lone parents Rented terraces or flat Periods of unemployment Diverse ethnicity Relative higher benefit take up Council tax summons & Parking Permits	Suburban larger families on moderate income Families with children Suburban, semis or terrace Asian background Middle income Multi-person households Period of unemployment Relative higher benefit take	Middle aged families in suburban neighbourhood • Middle aged families • Semi-detached with mortgage • School age children • Good incomes • Regular savings • Intermediate/lower professionals • Non-smokers, low alcohol intake • Active lifestyles • Low levels of crime • Pays council tax via direct debit • Relatively low users of public service
		Communication Preference	
	Segment G	Segment F	Segment C
	 Like to use internet to gain information about services Like to access information and services via mobile telephones Tend to be unreceptive to gaining information face to face Tend not to use local newspapers for 	 Receptive to accessing information over the telephone and via mobile texts Prefer to gain some information face to face Prefer to gain some information from local newspapers 	 High propensity internet use for information and services Less likely to use telephone Unreceptive to face to face communication Tend to gain information from local newspapers

information